265 Edinburgh Road North

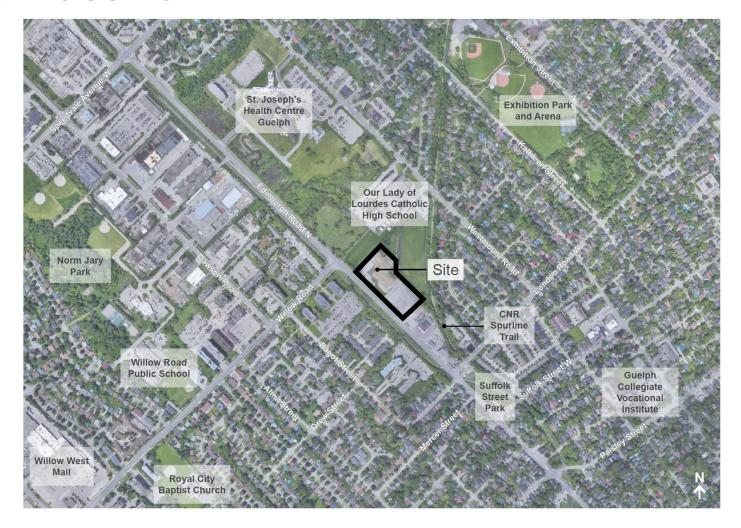
Official Plan Amendment Zoning Bylaw Amendment

Public Meeting – February 8, 2021





Site Location





Site

- 1.6 hectares (3.9 acres)
- Currently vacant
- Adjacent land uses vary and include institutional, commercial and residential



Existing conditions of the Site, as seen from Edinburgh Road North. Source: Google Street View, 2019



Edinburgh Road North Streetscape with CN Railway on left and the Site on the right. Source: Google Street View, 2019



Proposed Official Plan and Zoning By-law Amendments

- Redesignate the Site from Service Commercial to Medium Density Residential
 - Site specific policies proposed:
 - To permit convenience commercial uses to a maximum of 440 m2 (400 m2 permitted in the Medium Density designation)
 - Maximum height of 7 storeys (6 permitted in the Medium Density designation)
- Rezone the Site from Service Commercial One Zone (SC.1) to a Specialized General Apartment Zone (R.4A)
 - Site specific regulations proposed:
 - Convenience commercial uses to be permitted
 - Side yard setback of 3.0 metres (13.1 required)
 - Minimum landscaped open space of 35.5% (40% required)
 - Maximum Floor Space Index of 1.01 (1.0 permitted)
 - Maximum angular plane of 49 degrees (45 degrees permitted)



Supporting Studies

- Commercial Function Assessment Ward Land Economics Inc.
- Functional Servicing and Stormwater Management Report GM Blue Plan Engineering
- Traffic Impact Study Trans-Plan Transportation Engineering
- Noise and Vibration Assessment SLR Consulting Ltd.
- Planning Justification Report GSP Group
- Urban Design Brief GSP Group
- Phase One and Two Environmental Site Assessment GeoPro Consulting Limited




Proposed Development - Site Plan





Proposed Development – Elevations



South Elevation (facing Edinburgh Road North)



North Elevation (facing Parking Area)



East Elevation



West Elevation



Proposed Development – Elevations



South Elevation (facing Edinburgh Road North)



North Elevation (facing Parking Area)



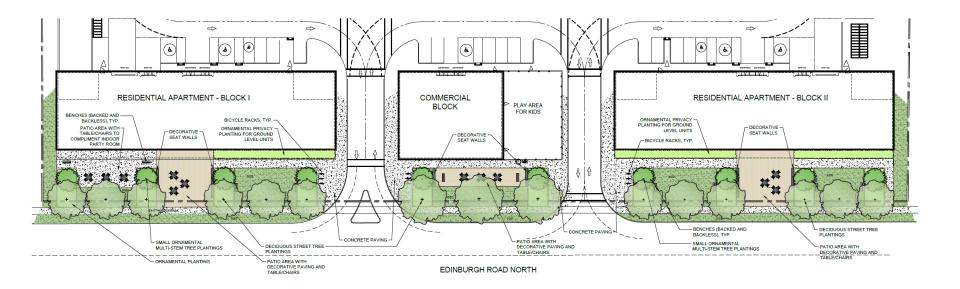
East Elevation



West Elevation



Streetscape Plan





Questions/Comments

