

Downtown Renewal: Status Update

Committee of the Whole Presentation

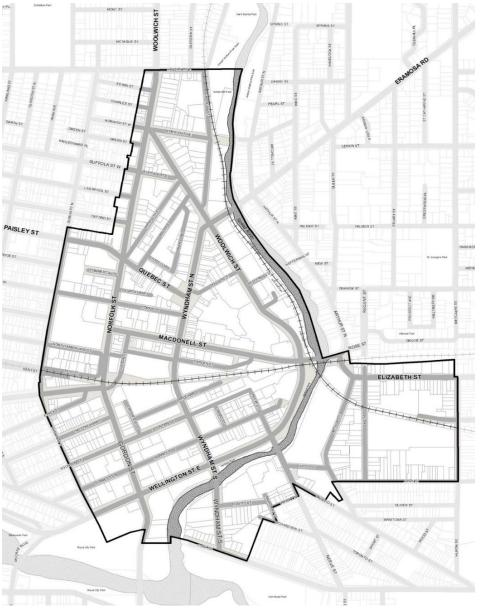
June 6, 2023





Downtown Boundary

Matches the Downtown Secondary Plan boundary







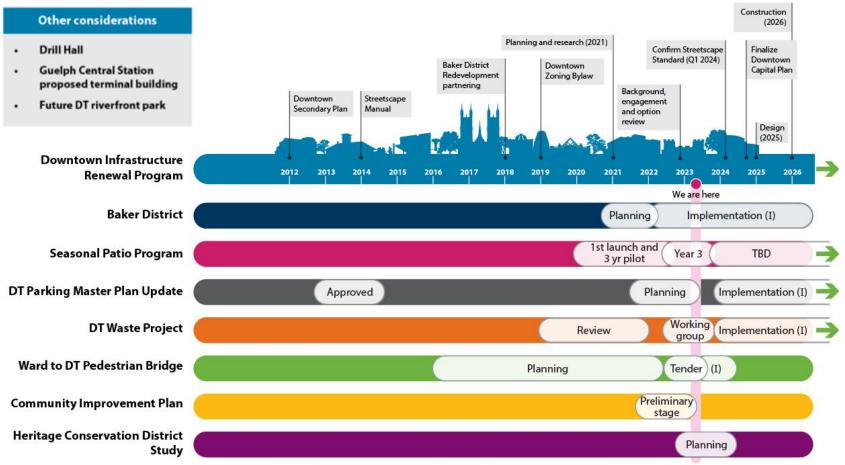
DT Renewal Corporate Alignment







Downtown Renewal







Our Future Downtown





These images are from the 2014 Streetscape Manual and will be updated and refined to reflect the recommendations of the DT Infrastructure Renewal program



DTIRP Program Goals

Future	Make Downtown Future Ready by improving critical road and
Ready DT	underground infrastructure to provide quality service and
neady br	support the growth and economic vitality of our city's core

ImplementImplement the vision for Downtown including engaging and
consulting with the community on the scope, pace and look of
the finished works

InnovativeMitigate construction disturbance through proactiveapproachcommunication and innovative approaches



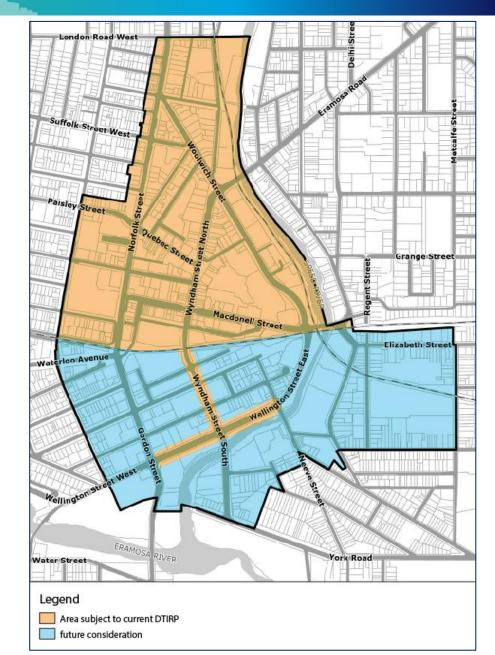


DTIRP Study Area

Primary streets and structures:

- Quebec Street
- Wyndham Street
- Macdonell Street
- Woolwich Street
- Macdonell Bridge & Allan's Dam Structures
- Baker Street (started)








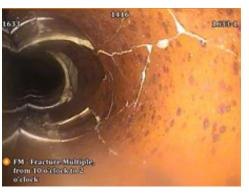
DTIRP Program Approach and Timeline

- 1. Preparation \rightarrow 2020 (done)
- 2. Ongoing communications and community engagement \rightarrow now until end of construction
- 3. Planning and research \rightarrow started in 2021
- Complete Capital Implementation Plan → 2024
- 5. Design \rightarrow starting as soon as 2025
- 6. Construction → starting as soon as 2026 with utilities (gas, telecoms) likely beforehand




DTIRP – Why?

















Environmental Assessments

- Two EA's underway
- Wyndham Street EA
 - Consideration of lane reduction along corridor and configuration of St. Georges Square
- Macdonell and Allan Structures EA
 - Two bridges and spillway structural needs
- Long list of options presented Nov 2022
- Short list of options

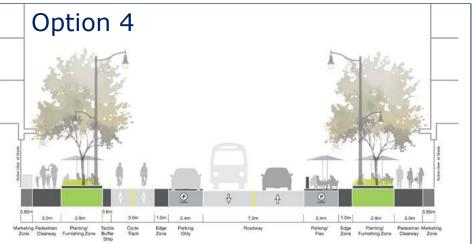




Wyndham Street – Short List



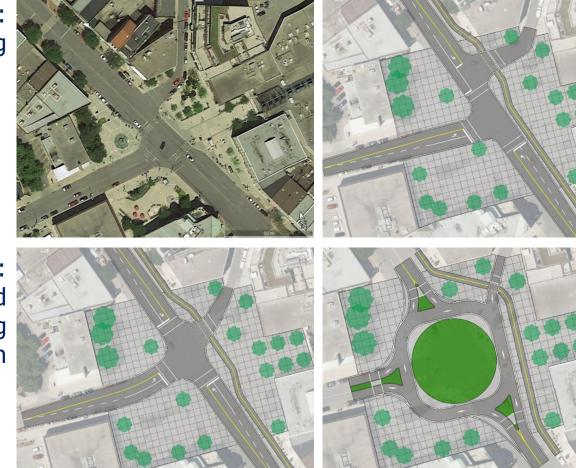






St. George's Square – Short List

Option 1: Do Nothing



Option 2: Standard Intersection Improvements

Option 4: Traffic Circle

Option 3: Realigned 4-leg intersection





Macdonell Bridge – Short list of options









Allans Dam Bridge – Short List of options



Creating a place for everyone.



Allans Dam Structures – Short List of options

Sluiceway



Spillway







Community Engagement Overview

August 2021

- Meeting with Downtown business owners
- Launch of project Have Your Say page
- Notices distributed to local residents
- August-September 2022
 - 3 pop-up events & Have Your Say (over 200 participants)
 - Meeting with DGBA





Community Engagement Overview (2)

October-December 2022

- Meeting with DGBA
- Open House (46 attendees in-person, 31 attendees virtually)
- Online engagement through HYS (164 participants)
- Follow-up survey (140 participants)

June/July 2023

In-person and online engagement on EA short-lists





DTIRP Next Steps

- June/July 2023 community consultation and engagement on the EA short lists
- 2023/2024 continue to gather background information and develop technical information for the Capital Implementation Plan
- Ongoing community consultation and engagement throughout the project
- 2025 Detailed design work
- 2026 Construction commences





DT Renewal Next Steps

- Ongoing and continuous integration of all projects
- Baker District construction continues including library groundbreaking
- Q2/Q3 2023 Construction of Ward to DT Pedestrian Bridge
- Q3/Q4 2023 Consideration of permanent Seasonal Patio Program; DT Parking Master Plan decision, Consideration of DT Waste Project recommendations.





DT Renewal Next Steps (2)

- Undertake the DT Heritage Conservation District Study
- Continue review of the City's Community Improvement Plan
- Planning for a new Guelph Central Station terminal building
- Work toward finding a final user for the Drill Hall

