# **GJR Multi-Use Trail**

Woolwich Street to Woodlawn Road

Heritage Guelph Committee, October 2024



### **Project Site**



### Woodlawn Memorial Park Candidate Cultural Heritage Landscape

- Between the Lakes Treaty (No. 3), negotiated in 1784 and ratified in 1792.
- Heritage Attributes:
  - Primary cemetery serving the City of Guelph and surrounding areas, established 1853
  - Prominent, central location at junctions of Highways 6 and 7
  - "Garden cemetery" design of mid-to-late 1800s with park-like, rolling topography, ornamental shrubs and mature trees, wide-spaced Victorian gravestones
  - Late nineteenth/early twentieth-century Greco Revival mausoleum, Gothic Revival buildings and stone gates




Woodlawn Memorial Park, Entrance Gates and Residence



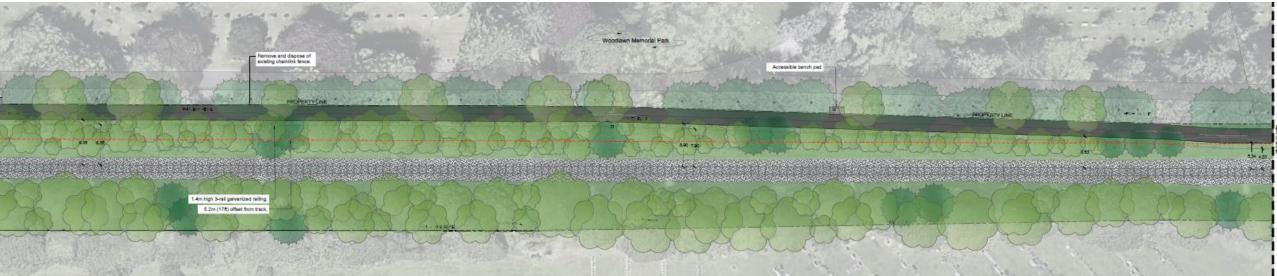
Woodlawn Memorial Park, Drew-Jacob Private Mausoleum

## Proposed design: Woodlawn Road to 540m

#### Proposed design from Woodlawn Road to 260m




#### Proposed design from 260m to 540m from Woodlawn Road



# **Proposed design: 540m to Woolwich Street**

#### Proposed design from 540m to 820m from Woodlawn Road



#### Proposed design from 820m to Woolwich Street



### Heritage Impact Assessment Recommendations

- **Trail railing** blend in with its surroundings (muted green or brown)
- Retaining wall low as possible and be visually compatible with the cemetery (stone masonry or concrete masonry to look like stone)
- **Benches** design cues taken from the cemetery (traditional slatted park bench design)
- Construction impacts Mitigate dirt and dust through post construction maintenance and restoration

